Robbie Liner	
Jan Rogers	
Barry Soudelier	Secretary/Treasurer
Terry Gold	
Clarence McGuire	
Angele Poiencot	Member
Travion Smith	Member
Wayne Thibodeaux	Member
Vacancy	Member

#### FEBRUARY 22, 2024, THURSDAY

#### 6:00 P.M.

### **TERREBONNE PARISH COUNCIL MEETING ROOM** Government Tower, 8026 Main Street, 2<sup>nd</sup> Floor, Houma, Louisiana

#### $\mathbf{A} \bullet \mathbf{G} \bullet \mathbf{E} \bullet \mathbf{N} \bullet \mathbf{D} \bullet \mathbf{A}$

#### I. <u>CONVENE AS THE ZONING & LAND USE COMMISSION</u>

#### A. INVOCATION & PLEDGE OF ALLEGIANCE

#### B. ROLL CALL

#### C. CONFLICTS DISCLOSURE

**D.** APPROVAL OF MINUTES
1. Approval of Minutes of Zoning & Land Use Commission for the Regular Meeting of January 18, 2024

#### E. COMMUNICATIONS

#### F. PUBLIC HEARING:

1. Rezone from R-1 (Single-Family Residential) to R-3 (Multi-Family Residential); Lot 8 & 1-8, Block 1, Catherine Subdivision, 8938 Norman Street; Daniel Turner, applicant (*Council District 1 / City of Houma Fire*)

#### G. NEW BUSINESS:

- 1. Planning Approval
  - Establish a church in a C-2 (General Commercial) zoning district; 6122 West Park Avenue; ICP Remanente Escogido, applicant (*Council District 3 / Bayou Cane Fire*)

#### H. STAFF REPORT

#### I. COMMISSION COMMENTS:

- 1. Zoning & Land Use Commissioners' Comments
- 2. Chairman Comments

#### J. PUBLIC COMMENTS

K. ADJOURN

#### II. CONVENE AS THE REGIONAL PLANNING COMMISSION

#### A. INVOCATION & PLEDGE OF ALLEGIENCE

#### B. ROLL CALL

C. CONFLICTS DISCLOSURE

#### D. APPROVAL OF MINUTES:

- 1. Houma-Terrebonne Regional Planning Commission Minutes for the Regular Meeting of January 18, 2024
- E. APPROVE REMITTANCE OF PAYMENT FOR THE FEBRUARY 22, 2024 INVOICES AND THE TREASURER'S REPORT OF JANUARY 2024
  - 1. Discussion and possible action regarding the acceptance of the Louisiana Compliance Questionnaire for the 2023 Audit

#### F. COMMUNICATIONS

#### G. OLD BUSINESS:

1.

1. a) Subdivision:

Subdivision:	Survey of 30.75 acre tract belonging to Eric A. Newman, et al former		
	being a portion of property belonging to Ellender Land, LLC		
Approval Requested:	Process D, Minor Subdivision		
Location:	396 LA Highway 24, Bourg, Terrebonne Parish, LA		
Government Districts:	Council District 9 / Bourg Fire District		
Developer:	Eric Newman & Monique Savoy		
Surveyor:	Keneth L. Rembert Land Surveyors		

- Public Hearing b)
- c) Variance Request: Variance from the fire hydrant distance requirements
- d) Consider Approval of Said Application

#### H. APPLICATIONS / NEW BUSINESS:

г	ı)	Subdivision:	Tracts "A" & "B," A Redivision of Property belonging to Ernie J. Crochet,
			<u>et al</u>
		Approval Requested:	Process D, Minor Subdivision
		Location:	944 Crochetville Road, Montegut, Terrebonne Parish, LA
		Government Districts:	Council District 9 / Montegut Fire District
		Developer:	Ernie J. Crochet
		Surveyor:	Keneth L. Rembert Land Surveyors

- Public Hearing b)
- Consider Approval of Said Application c)
- 2. a) Subdivision:

Subdivision:	Revised Lot 3-A & Lot 3-C, A Redivision of Lot 3-A belonging to Ennis
	<u>Paul Luke, Sr., et al</u>
Approval Requested:	Process D, Minor Subdivision
Location:	7984 Shrimpers Row, Dulac, Terrebonne Parish, LA
Government Districts:	Council District 7 / Grand Caillou Fire District
Developer:	Ennis P. Luke, Sr.
Surveyor:	Keneth L. Rembert Land Surveyors

- Public Hearing b)
- Consider Approval of Said Application c)
- Subdivision: 3. a)

Subdivision:	<u>Revised Parcel H and Lots 3 through 10 of Norby Estates Subdivision</u>
	<u>belonging to O'Neil and Donna Malbrough</u>
Approval Requested:	Process A, Re-Subdivision
Location:	4918, 4922, 4924, 4928, 4930, 4934, 4938, 4940 Highway 56, Chauvin,
	LA 70344, Terrebonne Parish, LA
Government Districts:	Council District 8 / Little Caillou Fire District
Developer:	O'Neil & Donna Malbrough
Surveyor:	GIS Engineering, LLC
-	

- b) Public Hearing
- Consider Approval of Said Application c)
- Subdivision 4. a)

Division of Property belonging to William J. Washam to create Tract WW-
<u>1 and WW-2</u>
Process D, Minor Subdivision
7060 & 7064 Main Street, Terrebonne Parish, LA
Council District 3 / Bayou Cane Fire District
William J. Washam
Leonard Chauvin P.E., P.L.S., Inc.

#### b) Public Hearing

Consider Approval of Said Application c)

4 D' ' '

5.	a)	Subdivision:

Subdivision:	A Division of Property belonging to Hebert Farm & Land Demolition,
	L.L.C. to create 17 Lot Extensions
Approval Requested:	Process D, Minor Subdivision
Location:	7818 Highway 56, Chauvin, Terrebonne Parish, LA
Government Districts:	Council District 8 / Little Caillou Fire District
Developer:	Hebert Farm & Land Demolition, L.L.C.
Surveyor:	Leonard Chauvin P.E., P.L.S., Inc.

- b) Public Hearing
- Consider Approval of Said Application c)

### I. STAFF REPORT

1. Reminder that Ethics Training Course as required by the State Legislature and the Parish Harassment, Discrimination, & Diversity Training must be done annually

### J. ADMINISTRATIVE APPROVAL(S):

- 1. Survey of Revised Lot 10, Block 5, Addendum No. 6 of Crescent Plantation Estates belonging to Myrtle N. Brewer; Sections 71 & 74, T17S-R16E, Terrebonne Parish, LA (434 Myrtle Grove Drive / Councilman Clyde Hamner, District 6)
- 2. Redivision of Property Lines of Tracts A, B, &C of Property Owned by Joseph O. Christiana, Jr. to create Raw Land Tract A-B-C-1; Sections 2, 3, 4, 44, & 45, T18S-R17E, Terrebonne Parish, LA (4570A Shrimpers Row / Councilman Danny Babin, District 7)
- 3. Revised Lots 5 & 6, A Redivision of Lots 5 & 6 belonging to Claude K. Pirtle, et ux; Section 9, T17S-R18E, Terrebonne Parish, LA (4272 & 4274 Country Drive, 102 Swamp Drive / Councilman Steve Trosclair, District 9)
- 4. Revised Lot 1, Block 2 and Revised Tract 1-B, A Redivision of Lot 1 and Revised Tract 1-B of Coastal Oaks Subdivision belonging to Coastal Commercial Properties, LLC; Sections 64, 65, & 104, T17S-R17E, Terrebonne Parish, LA (3537 & 3541 Bayou Black Drive / Councilman Danny Babin, District 7)

#### K. COMMITTEE REPORT:

1. Subdivision Regulations Review Committee

#### L. COMMISSION COMMENTS:

- 1. Planning Commissioners' Comments
- 2. Chairman's Comments

#### M. PUBLIC COMMENTS

#### N. ADJOURN

#### MINUTES

## HOUMA-TERREBONNE REGIONAL PLANNING COMMISSION

#### MEETING OF JANUARY 18, 2024

- A. The Chairman, Mr. Robbie Liner, called the meeting of January 18, 2024 of the HTRPC to order at 6:04 p.m. in the Terrebonne Parish Council Meeting Room with the Invocation led by Mr. Thibodeaux and the Pledge of Allegiance led by Mr. Jan Rogers.
- B. Upon Roll Call, present were: Mr. Robbie Liner, Chairman; Mr. Clarence McGuire; Mr. Jan Rogers, Vice-Chairman; Mr. Travion Smith; Mr. Barry Soudelier; and Mr. Wayne Thibodeaux. Absent at the time of Roll Call was: None. Also present were Mr. Christopher Pulaski, Director, Department of Planning & Zoning and Mr. Derick Bercegeay, Legal Advisor. *There were only six* (6) active members due to Mr. Kyle Faulk's position not being filled as well as no Parish President appointments selected.
- C. CONFLICTS DISCLOSURE: The Chairman reminded the Commissioners that if at any time tonight, a conflict of interest exists, arises, or is recognized, as to any issue during this meeting, he or she should immediately disclose it, and is to recuse himself or herself from participating in the debate, discussion, and voting on that matter. *There were no conflicts to report.*
- D. APPROVAL OF THE MINUTES:
  - 1. Mr. Rogers moved, seconded by Mr. Soudelier: "THAT the HTRPC accept the minutes as written, for the Regional Planning Commission for the regular meeting of December 21, 2023."

The Chairman called for a vote on the motion offered by Mr. Rogers. THERE WAS RECORDED: YEAS: Mr. McGuire, Mr. Rogers, Mr. Smith, Mr. Soudelier, and Mr. Thibodeaux; NAYS: None; ABSTAINING: Mr. Liner; ABSENT: None. THE CHAIRMAN DECLARED THE MOTION ADOPTED.

- \* ELECTION OF OFFICER:
  - 1. Mr. Rogers nominated Mr. Barry Soudelier for the position of Secretary/Treasurer.
    - (1) Mr. Rogers moved, seconded by Mr. Thibodeaux: "THAT nominations for the position of Secretary/Treasurer be closed."

The Chairman called for a vote on the motion offered by Mr. Rogers. THERE WAS RECORDED: YEAS: Mr. McGuire, Mr. Rogers, Mr. Smith, Mr. Soudelier, and Mr. Thibodeaux; NAYS: None; ABSTAINING: Mr. Liner; ABSENT: None. THE CHAIRMAN DECLARED THE MOTION ADOPTED.

(2) Mr. Smith moved, seconded by Mr. Thibodeaux: "THAT Mr. Barry Soudelier be elected as Secretary/Treasurer by acclamation."

The Chairman called for a vote on the motion offered by Mr. Smith. THERE WAS RECORDED: YEAS: Mr. McGuire, Mr. Rogers, Mr. Smith, Mr. Soudelier, and Mr. Thibodeaux; NAYS: None; ABSTAINING: Mr. Liner; ABSENT: None. THE CHAIRMAN DECLARED THE MOTION ADOPTED.

E. Mr. Rogers moved, seconded by Mr. Soudelier: "THAT the HTRPC remit payment for the January 18, 2024 invoices and approve the Treasurer's Report of December 2023."

The Chairman called for a vote on the motion offered by Mr. Rogers. THERE WAS RECORDED: YEAS: Mr. McGuire, Mr. Rogers, Mr. Smith, Mr. Soudelier, and Mr. Thibodeaux; NAYS: None; ABSTAINING: Mr. Liner; ABSENT: None. THE CHAIRMAN DECLARED THE MOTION ADOPTED.

- 1. Mr. Rogers encouraged everyone to deposit or cash their per diem checks in a timely manner so Finance may close out the 2023 financials.
- F. COMMUNICATIONS: None.
- G. OLD BUSINESS:

Mr. Rogers moved, seconded by Mr. Thibodeaux: "THAT Old Business be removed from the table and be considered at this time."

The Chairman called for a vote on the motion offered by Mr. Rogers. THERE WAS RECORDED: YEAS: Mr. McGuire, Mr. Rogers, Mr. Smith, Mr. Soudelier, and Mr. Thibodeaux; NAYS: None; ABSTAINING: Mr. Liner; ABSENT: None. THE CHAIRMAN DECLARED THE MOTION ADOPTED.

- The Chairman called to order the Public Hearing for an application by Eric Newman & Monique Savoy for Process D, Minor Subdivision, for the Survey of 30.75-acre tract belonging to Eric A. Newman, et al formerly being a portion of property belonging to Ellender Land, L.L.C.
  - a) Mr. Gene Milford, Milford & Associates, Inc., was present on behalf of Keneth L. Rembert Land Surveyors and stated they would like to continue the Public Hearing and consideration of the application until the next regular meeting.
  - b) Mr. Thibodeaux moved, seconded by Mr. Rogers: "THAT the HTRPC grant a motion to table Process D, Minor Subdivision, for the Survey of 30.75-acre tract belonging to Eric A. Newman, et al formerly being a portion of property belonging to Ellender Land, L.L.C. until the next regular meeting of February 22, 2024 as per the Developer's request."

The Chairman called for a vote on the motion offered by Mr. Thibodeaux. THERE WAS RECORDED: YEAS: Mr. McGuire, Mr. Rogers, Mr. Smith, Mr. Soudelier, and Mr. Thibodeaux; NAYS: None; ABSTAINING: Mr. Liner; ABSENT: None. THE CHAIRMAN DECLARED THE MOTION ADOPTED.

- 2. The Chairman called to order the Public Hearing for an application by HTRPC on behalf of Carrol & Judy Robichaux for reconsideration of Process D, Minor Subdivision, for the Redivision of Lot 7 and One Half of Lot 6, Block 12 of Castleguard South Subdivision, Citrus Court.
  - a) There was no one from the public present to speak.
  - b) Mr. Rogers moved, seconded by Mr. Soudelier: "THAT the Public Hearing be closed."

The Chairman called for a vote on the motion offered by Mr. Rogers. THERE WAS RECORDED: YEAS: Mr. McGuire, Mr. Rogers, Mr. Smith, Mr. Soudelier, and Mr. Thibodeaux; NAYS: None; ABSTAINING: Mr. Liner; ABSENT: None. THE CHAIRMAN DECLARED THE MOTION ADOPTED.

- c) Mr. Pulaski discussed the history of this property and his Staff Report regarding the desire for the property owner to sell the property to a non-family member and to remove the verbiage on the plat indicating the same.
- d) The Chairman recognized the property owner, Mr. Carrol Robichaux, 139 Citrus Court, who stated they wanted to sell their home and that they have purchased another home in Terrebonne Parish.
- e) Mr. Rogers moved, seconded by Mr. Smith: "THAT the HTRPC grant approval of the request for Process D, Minor Subdivision, Redivision of Lot 7 and One Half of Lot 6, Block 12 of Castleguard South Subdivision, Citrus Court, to remove the verbiage on the plat stating 'Sale of any lot to any person or party other than a member of the Frank Carrere Family will require approval of the Houma-Terrebonne Regional Planning Commission and compliance with all subdivision regulations."

The Chairman called for a vote on the motion offered by Mr. Rogers. THERE WAS RECORDED: YEAS: Mr. McGuire, Mr. Rogers, Mr. Smith, Mr. Soudelier, and Mr. Thibodeaux; NAYS: None; ABSTAINING: Mr. Liner; ABSENT: None. THE CHAIRMAN DECLARED THE MOTION ADOPTED.

#### H. APPLICATIONS / NEW BUSINESS: 1. The Chairman called to order

- The Chairman called to order the application by Carmen Thomas Jacobs requesting approval of Process D, Minor Subdivision, for the Division of Lot 16, Block 1 of Fontenot Estates Subdivision.
  - a) Mr. Gene Milford, Milford & Associates, Inc., was present on behalf of Charles L. McDonald Land Surveyor, Inc., to represent the application. He requested approval conditioned upon an approval letter from the Louisiana Department of Health.
  - b) There was no one present to speak on the matter.
  - c) Mr. Rogers moved, seconded by Mr. Thibodeaux: "THAT the Public Hearing be closed."

The Chairman called for a vote on the motion offered by Mr. Rogers. THERE WAS RECORDED: YEAS: Mr. McGuire, Mr. Rogers, Mr. Smith, Mr. Soudelier, and Mr. Thibodeaux; NAYS: None; ABSTAINING: Mr. Liner; ABSENT: None. THE CHAIRMAN DECLARED THE MOTION ADOPTED.

тт

1

Mr. Pulaski discussed the Staff Report and stated Staff would recommend d) conditional approval provided upon the municipal addresses being depicted on the plat and submittal of an approval letter from the Louisiana Department of Health. Mr. Soudelier moved, seconded by Mr. Rogers: "THAT the HTRPC grant e) approval of the application for Process D, Minor Subdivision, for the Division of Lot 16, Block 1 of Fontenot Estates Subdivision conditioned upon municipal addresses being depicted on the plat and submittal of an approval letter from the Louisiana Department of Health.' The Chairman called for a vote on the motion offered by Mr. Soudelier. THERE WAS RECORDED: YEAS: Mr. McGuire, Mr. Rogers, Mr. Smith, Mr. Soudelier, and Mr. Thibodeaux; NAYS: None; ABSTAINING: Mr. Liner; ABSENT: None. THE CHAIRMAN DECLARED THE MOTION ADOPTED. I. STAFF REPORT: Discussion was held regarding the American Planning Association's National Conference 1 to be held April 13-16, 2024 in Minneapolis, Minnesota. Mr. Thibodeaux moved, seconded by Mr. Smith: "THAT the HTRPC authorize a) any Commissioner to attend the American Planning Association's National Conference to be held April 13-16, 2024 in Minneapolis, Minnesota and cover travel and related expenses." The Chairman called for a vote on the motion offered by Mr. Thibodeaux. THERE WAS RECORDED: YEAS: Mr. McGuire, Mr. Rogers, Mr. Smith, Mr. Soudelier, and Mr. Thibodeaux; NAYS: None; ABSTAINING: Mr. Liner; ABSENT: None. THE CHAIRMAN DECLARED THE MOTION ADOPTED. J. ADMINISTRATIVE APPROVAL(S): Mr. Rogers moved, seconded by Mr. Burgard: "THAT the HTRPC acknowledge for the record the following Administrative Approvals 1-4.' Redivision of Lot Lines of Tract A belonging to Joseph Provost, Tract B belonging 1 to Angela P. Pitre, and A Tract of Land owned by Joseph Provost, Angela Pitre and Betty T. Provost into Tracts P-1, P-2, and P-3; Sections 86 & 87, T16S-R15E, Terrebonne Parish, LA (5306 North Bayou Black Drive / Councilman Carl Harding, District 2) 2. Revised Lots 60 & 61, A Redivision of Lots 60 & 61 of Block 10, Rev. Add. No. 1 to Broadmoor Heights Subdivision; Sections 2, 4, & 94, T17S-R17E, Terrebonne Parish, LA (611 & 613 Walker Drive / Councilman Clayton Voisin, Jr., District 3) 3. Revised Tract P, A Redivision of Revised Tract P, Property belonging to The Kenneth Wood Family, LLC, et al; Section 9, T16S-R16E, Terrebonne Parish (208 Rebecca Pond Road / Carl Harding, District 2) Survey and Division of Property belonging to Patrick L. Bussey, Joyce N. Bussey, 4. Michelle L. Reaux, and Joshua J. Reaux, also Property belonging to Natasha D. McReynolds into Lot 1 and Lot 2; Section 7, T16S-R17E, Terrebonne Parish, LA (4875 & 4891 West Park Ave. / Councilman John Amedée, District 4) The Chairman called for a vote on the motion offered by Mr. Rogers. THERE WAS RECORDED: YEAS: Mr. McGuire, Mr. Rogers, Mr. Smith, Mr. Soudelier, and Mr. Thibodeaux; NAYS: None; ABSTAINING: Mr. Liner; ABSENT: None. THE CHAIRMAN DECLARED THE MOTION ADOPTED. K. COMMITTEE REPORT: Subdivision Regulations Review Committee: None. 1. **COMMISSION COMMENTS:** L. 1 Planning Commissioners' Comments: None. 2. Chairman's Comments: None. M. PUBLIC COMMENTS: None. N. Mr. Rogers moved, seconded Mr. Soudelier: "THAT there being no further business to come before the HTRPC, the meeting be adjourned at 6:21 p.m." The Chairman called for a vote on the motion offered by Mr. Rogers. . THERE WAS RECORDED: YEAS: Mr. McGuire, Mr. Rogers, Mr. Smith, Mr. Soudelier, and Mr. Thibodeaux; NAYS: None; ABSTAINING: Mr. Liner; ABSENT: None. THE CHAIRMAN DECLARED THE MOTION ADOPTED.

Becky m Becnel

Becky M. Becnel, Minute Clerk Houma-Terrebonne Regional Planning Commission

Post Office Box 1446, Houma, Louisiana 70361-1446 Phone (985) 873-6793 • httpcinfo@tpcg.org

**JANUARY 2024** 

HOUMA TERREBONNE REGIONAL PLANNING C	OMMISSION	
BALANCE BROUGHT FORWARD		67,050.42
EXPENDITURES:		
HOUMA-TERR PLANNING COMM. MEMBERS (Per Diems January 2024)	277.02	
GANNETT LOUISIANA LOCALI Q (Publications - December 2023)	1,455.75	
TPCG (Postage - December 2023)	23.20	
LA Dept of Revenue (2023 - 4th Qtr. Taxes)	0.00	
Beck Becnel (Reim - Supplies)	-	
CHASE BANK (Service Fees)	30.00	
TOTAL EXPENDITURES SUBTOTAL ACCOUNTS RECEIVABLE	. 65,264.45	
ENDING BALANCE		104,685.03
Chase Bank - Savings Account		101,329. <mark>05</mark>
Chase One Bank - Checking Account TOTAL		3,355.98

ROBBIE LINER, Chairman JAN ROGERS, Vice Chairman RACHAEL ELLENDER, Secretary/Treasurer Ross Burgard Kyle Faulk Clarence McGuire Travion Smith Barry Soudelier Wayne Thibodeaux CHRISTOPHER M. PULASKI, PLA Director BECKY M. BECNEL Minute Clerk DERICK BERCEGEAY Legal Advisor

Terrebonne Parish Consolidated Government Planning & Zoning Department www.tpcg.org/planning

#### HOUMA-TERREBONNE REGIONAL PLANNING COMMISSION 2023 - JANUARY TREASURER'S REPORT PAGE 2

#### ACCOUNTS RECEIVABLE:

Interest on Money Market Account	3.47
Interest on Checking Account	0.05
Daniel Turner	25.00
Charles L. McDonald Land Surveyor, Inc	142.06
Soileau Surveying, LLC	125.00
Keneth L. Rembert Land Surveyors	125.00
Keneth L. Rembert Land Surveyors	125.00
David A. Waitz Engineering & Surveying, Inc	125.00
Bond	38,750.00

Secretary/Treasurer
Title
Chairman
Title

\$ 39,420.58

#### HOUMA TERREBONNE REGIONAL PLANNING COMMISSION P. O. BOX 1446 HOUMA, LA. 70361

#### Outstanding invoices and disbursements

#### OPERATING ACCOUNT

		Invoice			
	Date	Number	Vendor	Description	Amount
	2/22/2024		Tery Gold	Per Diem	46.17
	2/22/2024		Robbie R. Liner	Per Diem	46.17
	2/22/2024		Clarence McGuire Jr.	Per Diem	46.17
199 A	2/22/2024		Angele Poiencot	Per Diem	46.17
	2/22/2024		Jan J. Rogers	Per Diem	46.17
	2/22/2024		Travion Smith	Per Diem	46.17
	2/22/2024		Barry J. Soudelier	Per Diem	46.17
	2/22/2024		Wayne Thibodeaux	Per Diem	46.17
	2/22/2024	1	Gannett Louisiana LoCali Q	Advertising	1,525.50
	2/22/2024		TPCG	Postage	56.68
	2/22/2024		Raganit Stamps & Printing	Office Supplies	47.59
	2/22/2024		Ledet Insurance	Insurance	500.00

TOTAL OPERATING EXPENDITURES

2,499.13

Title

Date	Invoice	Vendor	Description	Amount -
2/22/2024		H-T Reg. Plan Comm	Transfer	5,000.00
ÿ				
2/22/2024		2.		_
Date		Approved by:	Title	
2/22/2024		Spenda Gulyour	Accountant	

Approved by:

2/22/2024 Date

Receipts February 1st through February 28th, 2024

ICP Remanente Escogido	10.00
Keneth L. Rembert Land Surveyors	151.07
Keneth L. Rembert Land Surveyors	159.76
Oneil P. Malbrough Jr	142.38
Leonard Chauvin, P.E., P.L.S., Inc.	142.38
Leonard Chauvin, P.E., P.L.S., Inc.	229.28
Myrtle N. Brewer	125.00
Leonard Chauvin, P.E., P.L.S., Inc.	125.00
Keneth L. Rembert Land Surveyors	125.00
Keneth L. Rembert Land Surveyors	125.00

......

1,334.87

Chase Bank Money Market Account Balance \$96,329.05 Chase Bank Checking Account Balance \$5,105.85

#### LOUISIANA COMPLIANCE QUESTIONNAIRE (For Audit Engagements of Governments)

Dear Chief Executive Officer:

Attached is the Louisiana Compliance Questionnaire that is to be completed by you or your staff. This questionnaire is a required part of a financial audit of Louisiana state and local government agencies. The completed and signed questionnaire must be presented to and adopted by the governing body, if any, of your organization by means of a formal resolution in an open meeting. Independently elected officials should sign the document, in lieu of such a resolution.

The completed and signed questionnaire and a copy of the adoption instrument, if appropriate, **must be given to the auditor at the beginning of the audit.** The auditor will, during the course of his/her regular audit, test the accuracy of the responses in the questionnaire. It is not necessary to return the questionnaire to the Legislative Auditor's office.

Certain portions of the questionnaire may not be applicable to your organization. In such cases, it is appropriate to mark the representation "not applicable." However, you must respond to each applicable representation. A 'yes' answer indicates that you have complied with the applicable law or regulation. A 'no' answer to any representation indicates a possible violation of law or regulation and, as such, should be fully explained. These matters will be reviewed by the auditor during the course of his/her audit. Please feel free to attach a further explanation of any representation.

Your cooperation in this matter will be greatly appreciated.

Sincerely,

Michael J Waguespack, CPA Louisiana Legislative Auditor

Enclosure

#### LOUISIANA COMPLIANCE QUESTIONNAIRE (For Audit Engagements of Government Agencies)

\_\_\_\_ (Date Transmitted)

	(CPA Firm Name)
·	(CPA Firm Address)
	(City, State Zip)

In connection with your audit of our financial statements as of \_\_\_\_\_\_\_ and for \_\_\_\_\_\_ (period of audit) for the purpose of expressing an opinion as to the fair presentation of our financial statements in accordance with accounting principles generally accepted in the United States of America, to assess our internal control structure as a part of your audit, and to review our compliance with applicable laws and regulations, we confirm, to the best of our knowledge and belief, the following representations. These representations are based on the information available to us as of

#### \_\_(date completed/date of the representations).

#### PART I. AGENCY PROFILE

1. Name and address of the organization.

Houma Terrebonne Regional Planning Commission

P.O. Box 1446

Houma, LA 70361

2. List the population of the municipality or parish based upon the last official United States Census or most recent official census (municipalities and police juries only). Include the source of the information.

104,786 Bureau of Economic Analysis

3. List names, addresses, and telephone numbers of entity officials. Include elected/appointed members of the governing board, chief executive and fiscal officer, and legal counsel.

See Attached (Exhibit A)

4. Period of time covered by this questionnaire.

January 1, 2023 – December 31, 2023

5. The entity has been organized under the following provisions of the Louisiana Revised Statute(s) (R.S.) and, if applicable, local resolutions/ordinances.

LA R.S. 3:101-119:130-140

6. Briefly describe the public services provided.

The purpose of the Commission shall be to guide and coordinate the total development of Terrebonne Parish by examining the parish, as a whole, through the elevation of population characteristics, economy, natural resources, land uses, transportation system(s), public facilities, utilities, and services. The Commission also serves to monitor special needs and problems, both physical and social, and controls development of Terrebonne Parish to the extent that these needs and problems are properly addressed to insure the health, safety, and welfare of all its citizens.

7. Expiration date of current elected/appointed officials' terms.

See Attached (Exhibit -B)

#### LEGAL COMPLIANCE

#### PART II. PUBLIC BID LAW

- 8. The provisions of the public bid law, R.S. Title 38:2211-2296, and, where applicable, the regulations of the Division of Administration, State Purchasing Office have been complied with.
  - A) All public works purchases exceeding \$250,000 have been publicly bid.
  - B) All material and supply purchases exceeding \$30,000 have been publicly bid.

Yes[]No[]N/A[X]

#### PART III. CODE OF ETHICS LAW FOR PUBLIC OFFICIALS AND PUBLIC EMPLOYEES

9. It is true that no employees or officials have accepted anything of value, whether in the form of a service, loan, or promise, from anyone that would constitute a violation of R.S. 42:1101-1124.

Yes[X] No[] N/A[]

10. It is true that no member of the immediate family of any member of the governing authority, or the chief executive of the governmental entity, has been employed by the governmental entity after April 1, 1980, under circumstances that would constitute a violation of R.S. 42:1119.

Yes[X] No[] N/A[]

#### PART IV. LAWS AFFECTING BUDGETING

11. We have complied with the budgeting requirements of the Local Government Budget Act (R.S. 39:1301-15) R.S. 39:33, or R.S. 39:1331-1342, as applicable:

A. Local Budget Act

1. We have adopted a budget for the general fund and all special revenue funds (R.S. 39:1305).

2. The chief executive officer, or equivalent, has prepared a proposed budget that included a budget message, a proposed budget for the general fund and each special revenue fund, and a budget adoption instrument that defined the authority of the chief executive and administrative officers to make budgetary amendments within various budget classifications without approval by the governing authority, as well as those powers reserved solely to the governing authority. Furthermore, the proposed expenditures did not exceed estimated funds to be available during the period (R.S. 39:1305).

3. The proposed budget was submitted to the governing authority and made available for public inspection at least 15 days prior to the beginning of the budget year (R.S. 39:1306).

4. To the extent that proposed expenditures were greater than \$500,000, we have made the budget available for public inspection and have advertised its availability in our official journal. The advertisement included the date, time, and place of the public hearing on the budget. Notice has also been published certifying that all actions required by the Local Government Budget Act have been completed (R.S. 39:1307).

5. If required, the proposed budget was made available for public inspection at the location required by

R.S. 39:1308.

6. All action necessary to adopt and finalize the budget was completed prior to the date required by state law. The adopted budget contained the same information as that required for the proposed budget (R.S. 39:1309).

7. After adoption, a certified copy of the budget has been retained by the chief executive officer or equivalent officer (R.S. 39:1309).

8. To the extent that proposed expenditures were greater than \$500,000, the chief executive officer or equivalent notified the governing authority in writing during the year when actual receipts plus projected revenue collections for the year failed to meet budgeted revenues by five percent or more, or when actual expenditures plus projected expenditures to year end exceeded budgeted expenditures by five percent or more (R.S. 39:1311).

9. The governing authority has amended its budget when notified, as provided by R.S. 39:1311. (Note, general and special revenue fund budgets should be amended, regardless of the amount of expenditures in the fund, when actual receipts plus projected revenue collections for the year fail to meet budgeted revenues by five percent or more; or when actual expenditures plus projected expenditures to year end exceed budgeted expenditures by five percent or more. State law exempts from the amendment requirements special revenue funds with anticipated expenditures of \$500,000 or less and exempts special revenue funds whose revenues are expenditure-driven - primarily federal funds-from the requirement to amend revenues.)

Yes[X]No[]N/A[]

**B. State Budget Requirements** 

1. The state agency has complied with the budgetary requirements of R.S. 39:33.

Yes[]No[]N/A[X]

C. Licensing Boards

1. The licensing board has complied with the budgetary requirements of R.S. 39:1331-1342.

Yes[] No[] N/A[X]

## PART V. ACCOUNTING, AUDITING, AND FINANCIAL REPORTING LAWS

12. We have maintained our accounting records in such a manner as to provide evidence of legal compliance and the preparation of annual financial statements to comply with R.S. 24:513 and 515, and/or 33:463.

Yes[X]No[]N/A[]

13. All non-exempt governmental records are available as a public record and have been retained for at least three years, as required by R.S. 44:1, 44:7, 44:31, and 44:36.

Yes [ X ] No [ ] N/A [ ]

14. We have filed our annual financial statements in accordance with R.S. 24:514, and 33:463 where applicable. Yes [ X ] No [ ] N/A [ ]

15. We have had our financial statements audited in a timely manner in accordance with R.S. 24:513. Yes [ X ] No [ ] N/A [ ]

16. We did not enter into any contracts that utilized state funds as defined in R.S. 39:72.1 A. (2); and that were subject to the public bid law (R.S. 38:2211, et seq.), while the agency was not in compliance with R.S. 24:513 (the audit law).

Yes[] No[] N/A[X]

17. We have complied with R.S. 24:513 A. (3) regarding disclosure of compensation, reimbursements, benefits and other payments to the agency head, political subdivision head, or chief executive officer.

Yes[X]No[]N/A[]

18. We have remitted all fees, fines, and court costs collected on behalf of other entities, in compliance with applicable Louisiana Revised Statutes or other laws.

19. We have complied with R.S. 24:515.2 regarding reporting of pre- and post- adjudication court costs.

fines and fees assessed or imposed; the amounts collected; the amounts outstanding; the amounts retained; the amounts disbursed, and the amounts received from disbursements. Yes[X]No[]N/A[]

20. We have complied with the provisions of the Open Meetings Law, provided in R. S. 42:11 through

21. We have maintained records of our fixed assets and movable property records, as required by R.S. 24:515 and/or 39:321-332, as applicable.

 We have complied with the fiscal agency and cash management requirements of R.S. 39:1211-45 and 49:301-327, as applicable.

FISCAL AGENCY AND CASH MANAGEMENT LAWS

23. It is true we have not incurred any long-term indebtedness without the approval of the State Bond Commission, as provided by Article VII, Section 8 of the 1974 Louisiana Constitution, Article VI, Section 33 of the 1974 Louisiana Constitution, and R.S. 39:1410.60-1410.65.

24. We have complied with the debt limitation requirements of state law (R.S. 39:562). Yes[X] No[] N/A[]

**REVENUE AND EXPENDITURE RESTRICTION LAWS** 

25. We have complied with the reporting requirements relating to the Fiscal Review Committee of the State Bond Commission (R.S. 39:1410.62).

26. We have restricted the collections and expenditures of revenues to those amounts authorized by Louisiana statutes, tax propositions, and budget ordinances.

Yes [X] No [] N/A [] 27. It is true we have not advanced wages or salaries to employees or paid bonuses in violation of Article VII, Section 14 of the 1974 Louisiana Constitution, R.S. 14:138, and AG opinion 79-729.

Yes[X]No[]N/A[] 28. It is true that no property or things of value have been loaned, pledged, or granted to anyone in violation of Article VII, Section 14 of the 1974 Louisiana Constitution.

Yes [X] No[] N/A[]

#### PART XI. **ISSUERS OF MUNICIPAL SECURITIES**

29. It is true that we have complied with the requirements of R.S. 39:1438.C.

Yes[X] No[] N/A[]

#### QUESTIONS FOR SPECIFIC GOVERNMENTAL UNITS PART XI.

#### 42:28.

MEETINGS

PART VI.

PART VII.

PART VIII.

PART IX.

PART X.

ASSET MANAGEMENT LAWS

**DEBT RESTRICTION LAWS** 

Yes[X] No[] N/A[]

Yes [X] No [] N/A []

Yes[X]No[]N/A[]

Yes[X]No[]N/A[]

Yes [X ] No [ ] N/A [ ]

Yes ] No [ ] N/A [X]

#### Parish Governments

30. We have adopted a system of road administration that provides as follows:

- A. Approval of the governing authority of all expenditures, R.S. 48:755(A).
- B. Development of a capital improvement program on a selective basis, R.S. 48:755.
- C. Centralized purchasing of equipment and supplies, R.S. 48:755.
- D. Centralized accounting, R.S. 48:755.
- E. A construction program based on engineering plans and inspections, R.S. 48:755.
- F. Selective maintenance program, R.S. 48:755.
- G. Annual certification of compliance to the auditor, R.S. 48:758.

Yes[]No[]N/A[X]

#### School Boards

31. We have complied with the general statutory, constitutional, and regulatory provisions of the Louisiana Department of Education, R.S. 17:51-400.

Yes [ ] No [ ] N/A [ X ] 32. We have complied with the regulatory circulars issued by the Louisiana Department of Education that govern the Minimum Foundation Program.

Yes[]No[]N/A[X]

33. We have, to the best of our knowledge, accurately compiled the performance measurement data contained in the following schedules and recognize that your agreed-upon procedures will be applied to such schedules and performance measurement data:

Parish school boards are required to report, as part of their annual financial statements, measures of performance. These performance indicators are found in the supplemental schedules:

- Schedule 1, General Fund Instructional and Support Expenditures and Certain Local Revenue Sources
- Schedule 2, Class Size Characteristics

We have also, to the best of our knowledge, accurately compiled the performance measurement data contained in the following schedules, and recognize that although the schedules will not be included in the agreed-upon procedures report, the content of the schedules will be tested and reported upon by school board auditors in the school board performance measures agreed-upon procedures report:

- Education Levels of Public School Staff
- Experience of Public Principals, Assistant Principals, and Full-time Classroom Teachers
- Public School Staff Data: Average Salaries

We understand that the content of the first two schedules will be tested and reported upon together.

Yes[]No[]N/A[X]

Tax Collectors

34. We have complied with the general statutory requirements of R.S. 47.

Yes[]No[]N/A[X]

Sheriffs

35. We have complied with the state supplemental pay regulations of R.S. 40:1667.7.

Yes [ ] No [ ] N/A [ X ] 36. We have complied with R.S. 13:5535 relating to the feeding and keeping of prisoners.

Yes[]No[]N/A[X]

District Attorneys

37. We have complied with the regulations of the DCFS that relate to the Title IV-D Program. Yes [] No [] N/A [X]

Assessors 38. We have complied with the regulatory requirements found in R.S. Title 47. Yes[] No[] N/A[X] 39. We have complied with the regulations of the Louisiana Tax Commission relating to the reassessment of property. Yes [ ] No [ ] N/A [ X ] Clerks of Court 40. We have complied with R.S. 13:751-917 and applicable sections of R.S. 11:1501-1562. Yes[] No[] N/A[X] Libraries 41. We have complied with the regulations of the Louisiana State Library. Yes[]No[]N/A[X] **Municipalities** 42. Minutes are taken at all meetings of the governing authority (R.S. 42:20). Yes[] No[] N/A[X] 43. Minutes, ordinances, resolutions, budgets, and other official proceedings of the municipalities are published in the official journal (R.S. 43:141-146 and A.G. 86-528). Yes[]No[]N/A[X] 44. All official action taken by the municipality is conducted at public meetings (R.S. 42:11 to 42:28). Yes [ ] No [ ] N/A [ ] Airports 45. We have submitted our applications for funding airport construction or development to the Department of Transportation and Development as required by R.S. 2:802. Yes[]No[]N/A[X] 46. We have adopted a system of administration that provides for approval by the department for any expenditures of funds appropriated from the Transportation Trust Fund, and no funds have been expended without department approval (R.S. 2:810). Yes [ ] No [ ] N/A [ X ] 47. All project funds have been expended on the project and for no other purpose (R.S. 2:810). Yes[] No[] N/A[X] 48. We have certified to the auditor, on an annual basis, that we have expended project funds in accordance with the standards established by law (R.S. 2:811). Yes[] No[] N/A[X] Ports 49. We have submitted our applications for funding port construction or development to the Department of Transportation and Development as required by R.S. 34:3452. Yes[]No[]N/A[X] 50. We have adopted a system of administration that provides for approval by the department for any expenditures of funds made out of state and local matching funds, and no funds have been expended without department approval (R.S. 34:3460). Yes [] No [] N/A [X] 51. All project funds have been expended on the project and for no other purpose (R.S. 34:3460). Yes [] No [] N/A [X] 52. We have established a system of administration that provides for the development of a capital improvement program on a selective basis, centralized purchasing of equipment and supplies, centralized accounting, and the selective maintenance and construction of port facilities based upon engineering plans and inspections (R.S. 34:3460). Yes [ ] No [ ] N/A [X]

53. We have certified to the auditor, on an annual basis, that we have expended project funds in

accordance with the standards established by law (R.S. 34:3461).	Yes [	]	No [	]	N/A	[X]	
Sewerage Districts							
54. We have complied with the statutory requirements of R.S. 33:3881-4	4159.10 Yes [		No [	]	N/A	[X]	
Waterworks Districts							
55. We have complied with the statutory requirements of R.S. 33:3811-3	3837. Yes [	]	No [	]	N/A	[ X ]	
Utility Districts							
56. We have complied with the statutory requirements of R.S. 33:4161-4	1546.2′ Yes [		No [	]	N/A	[ X ]	
Drainage and Irrigation Districts							
57. We have complied with the statutory requirements of R.S. 38:1601-1 R.S. 38:1751-1921 (Gravity Drainage Districts); R.S. 38:1991-2048 (Leve R.S. 38:2101-2123 (Irrigation Districts), as appropriate.							o
	Yes [	]	No [	]	N/A	[X]	
Fire Protection Districts							
58. We have complied with the statutory requirements of R.S. 40:1491-1	509. Yes [	]	No [	]	N/A	[X ]	
Other Special Districts							

59. We have complied with those specific statutory requirements of state law applicable to our district. Yes [] No [] N/A [X]

The previous responses have been made to the best of our belief and knowledge. We have disclosed to you all known noncompliance of the foregoing laws and regulations, as well as any contradictions to the foregoing representations. We have made available to you documentation relating to the foregoing laws and regulations.

We have provided you with any communications from regulatory agencies or other sources concerning any possible noncompliance with the foregoing laws and regulations, including any communications received between the end of the period under examination and the issuance of this report. We acknowledge our responsibility to disclose to you and the Legislative Auditor any known noncompliance that may occur subsequent to the issuance of your report.

Secretary	Date
Treasurer	Date
President	Date

## 2023 Exhibit A

#### NOT FOR PUBLIC DISTRIBUTION

JAN 14 2022 TPCG FINANCE DEPT

RECEIVED

## Houma-Terrebonne Regional Planning Commission

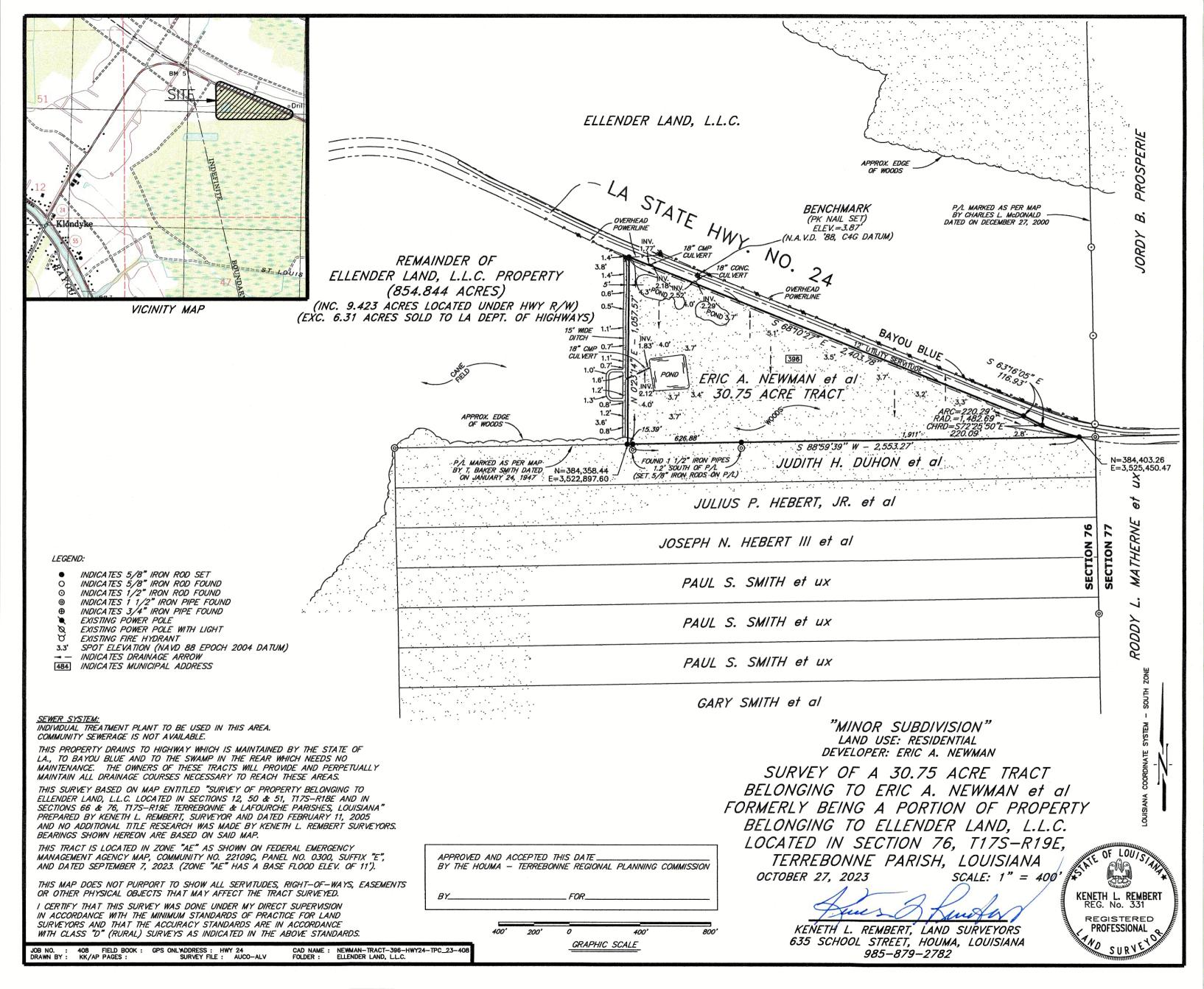
### MEMBERS

**Ross Burgard** Cell: (985) 637-0354 1323 Dr. Beatrous Road Theriot, LA 70397 rossburgard@yahoo.com **Rachael Ellender** Cell: (985) 852-6282 221 El Paso Drive Houma, LA 70360 rellender@cblarussa.com Kyle D. Faulk 985-804-5133 396 Tulip Drive Cell: Houma, LA 70360 kfaulk70@gmail.com Rev. Corion D. Gray Cell: 985-860-5485 233 Cherbourg Street Houma, LA 70363 pastorcdgray@gmail.com Robbie R. Liner Cell: (985) 688-9225 234 Longdale Drive Schriever, LA 70395 alligator\_hi@yahoo.com Jan J. Rogers Home: (985) 876-0709 4133 Bayou Estates Drive Cell: (985) 860-8131 Bourg, LA 70343 janjrogers@charter.net **Travion Smith** Cell: (985) 647-4017 395 Monarch Dr., Apt. A Houma, LA 70364 tray@theconveaux.com **Barry J. Soudelier** Cell: (985) 790-0171 106 Clay LeCompte Lane Chauvin, LA 70344 barry.soudelier@gmail.com; barryscamp@hotmail.com Wayne Thibodeaux Cell: (985) 381-0177 P.O. Box 990 Gray, LA 70359 twaynej@bellsouth.net Becky M. Becnel **Derick Bercegeay** Christopher Pulaski Minute Clerk Legal Advisor Planning & Zoning Director (985) 873-6793 (985) 876-4324 (985) 873-6569 bbecnel@tpcg.org derickb@hmlawfirm.com cpulaski@tpcg.org Revised January 14, 2022

P.O. Box 1446, Houma, Louisiana 70361 Phone (985) 873-6793 • Fax (985) 580-8141 • Email: httpcinfo@tpcg.org

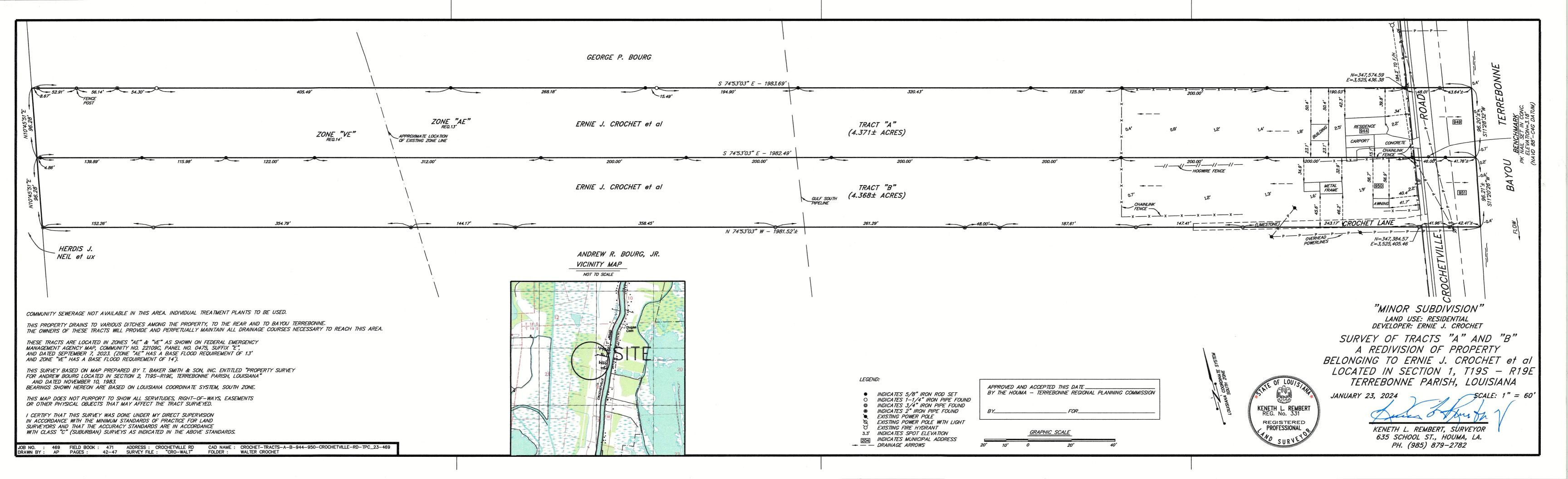
## APPLICATION

		SUBDIVISION C	)F P	ROPE	RTY		
APP	ROVAL REQUESTED:		-				
A	Raw Land		В.	-	_ Mobile Home Park		
	Re-Subdivision				_ Residential Building Park		
C	Major Subdivision				Conceptual/Preliminary		
	Conceptu	al			Engineering		
	Prelimina				Final		
	Engineeri		D.	X	Minor Subdivision		
	Final						
Variance(s) – Provide brief description below. On a separate sheet of paper, provide a detailed description of the variance, demonstrate valid hardship(s), and demonstrate why the issuance of the variance would not nullify the intent and purpose of the ordinance which may include the <i>X</i> public health, safety, and welfare. (Sec. 24.9.2.1)							
VARL	ANCE REQUESTED FOR FI	RE HIDRANI SINCE		E CAIV I	BE PLACED ON A 4" WATERLINE		
THE			IRF	PROCE	ESS OF THE APPLICATION:		
					to Eric A. Newman et al, formerly being a		
1.	Name of Subdivision: po						
2.	Developer's Name & Add	ess: Eric Newman	& Mo	nique Sc	woy 72178 Hwy 23, Venice, LA 70091		
	Owner's Name & Address	Eric Newman & M	loniq listed,	ue Savo attach a	y 72178 Hwy 23, Venice, LA 70091 dditional sheet if necessary		
3.	Name of Surveyor, Engine	eer, or Architect: K	ENEI	TH L. RE	EMBERT, SURVEYOR		
<u>SITE</u>	INFORMATION:	sonan 🖅 Horroszles analograpica activa	8				
4.	Physical Address: _3961	A State Highway 24 Bo	ourg,	LA			
5.	Location by Section, Tow	nship, Range: <u>SEC</u>	TION	76, T17	7S-R19E		
6.	Purpose of Development:	RECONFIGURE LO	OT LI	NE			
7.	Land Use:		8.	Sewer	rage Type:		
	X Single-Family R			X	Community Individual Treatment		
	Multi-Family Res Commercial	sidentia	2	<u>A</u>	Package Plant		
	Industrial		5		Other		
9.	Drainage:				ed Unit Development: Y 🗌 N 🛛		
	Curb & Gutter X Roadside Open	Ditobaa	11.		and Scale of Map: - 10/27/2023 SCALE 1"=400'		
	X Roadside Open		12.		cil District / Fire Tax Area:		
	Other			0			
13.	Number of Lots:		14.	Filing	Fees:		
CER	TIFICATION:						
l, _	THOMAS W. REHAGE	, certify this application	on ind	luding t	he attached date to be true and correct.		
THO	MAS W. REHAGE		0	Hon	no W. Keng		
Print	Applicant or Agent		Sig	inature o	of Applicant or Agent		
10/27	7/23				, ,		
Date	undersity of a stiffer that he /s		41	land in			
the A owne	pplication or that he/she has rs of the entire land included	submitted with this Ap within the proposal, the	plicat at ea	tion a co ch of the	cluded within the proposal and concurs with omplete, true and correct listing of all of the e listed owners concur with this Application, to submit and sign this Application on their		
behal	f.		/	-	A /		
ERIC	A. NEWMAN		1	N.	Nem.		
	Name of Signature		Sig	nature	a terretari de la constante de		
10/27	7/23						
Date		Deasy 11		17			
		PC23/	- 4	TI	Revised 11/3/2021		



P.O. Box 1446, Houma, Louisiana 70361 Phone (985) 873-6793 • Fax (985) 580-8141 • Email: httpcinfo@tpcg.org

	3	APPLIC SUBDIVISION O		DTV	
APP	ROVAL REQUESTED:	SOPPLAISION O	F PROPE	RIY	
A.	Raw Land		в	Mobile Home Pa	orte
	Re-Subdivision		D	Residential Buil	
с	Major Subdivision				ptual/Preliminary
	Conceptual			Engine	•
	Preliminary			Final	Johng
	Engineering		D. X	Minor Subdivisio	מר
	Final			_	
	Variance(s) – Provide brief description of the variance of the variance would not n public health, safety, and w	, demonstrate vali ullify the intent an	d hardship( d purpose d	s), and demonstra	te why the issuance
THE	FOLLOWING MUST BE COM	PLETE TO ENSU	RE PROCE		
					ONGING TO ERNIE
1.	Name of Subdivision: J. CR	OCHET ET AL			
2.	Developer's Name & Address	ERNIE J. CROC	CHET 4150 (	COUNTRY DR BOUI	RG, LA 70343
	Owner's Name & Address:	JAMES J. CROCH	ET, SR. 996	UNTRY DR BOURG, ARAGON RD MONT	LA 70343 TEGUT, LA 70377
e.		All owners must be li	sted, attach a	dditional sheet if neces	sary
3.	Name of Surveyor, Engineer,	or Architect: <u>KE</u>	NETH L. RE	MBERT, SURVEYO	R
SITE	INFORMATION:				810 -
4.	Physical Address: 944 CRO	CHETVILLE RD			
5.	Location by Section, Townshi			-R19E	
6.	Purpose of Development:	ECONFIGURE LO	T LINES	·	
7.	Land Use: X Single-Family Resid	ontial	8. Sewer	the second se	
	X Single-Family Reside		X	Community Individual Treatment	nent
	Commercial			Package Plant	
-	Industrial			_ Other	
9.	Drainage: Curb & Gutter			ed Unit Developme nd Scale of Map:	nt:Y 🗌 N 🖾
	X Roadside Open Dite		II. Date a	nd ocale of map.	
	Rear Lot Open Ditch	nes í		il District / Fire Tax	(
13.	X Other Number of Lots: 2		14. Filing F	rosclair / Mont	egut
			r-r. i ming i	ees4	51.01
UER	TIFICATION:				1
I,	K <u>ENETH L. REMBERT</u> , ce	rtify this application	n including th	ne attached date to	be true and correct.
KENI	ETH L. REMBERT		And		And
Print	Applicant or Agent		Signature o	f Applicant or Agent	<u> </u>
1/23/	24				
Date					
the A owne	indersigned certifies that he/she is pplication <b>or</b> that he/she has sub rs of the entire land included with hat he/she has been given specifi f.	mitted with this App in the proposal, tha	lication a co t each of the listed owner	mplete, true and cor listed owners concu to submit and sign t	rect listing of all of the ir with this Application,
ERNI	E J. CROCHET	`	Fini	il-Cashet	
	Name of Signature		Signature	J J	
1/23/	24	24 2	0		
		PC23/	- 6		Revised 11/3/2021

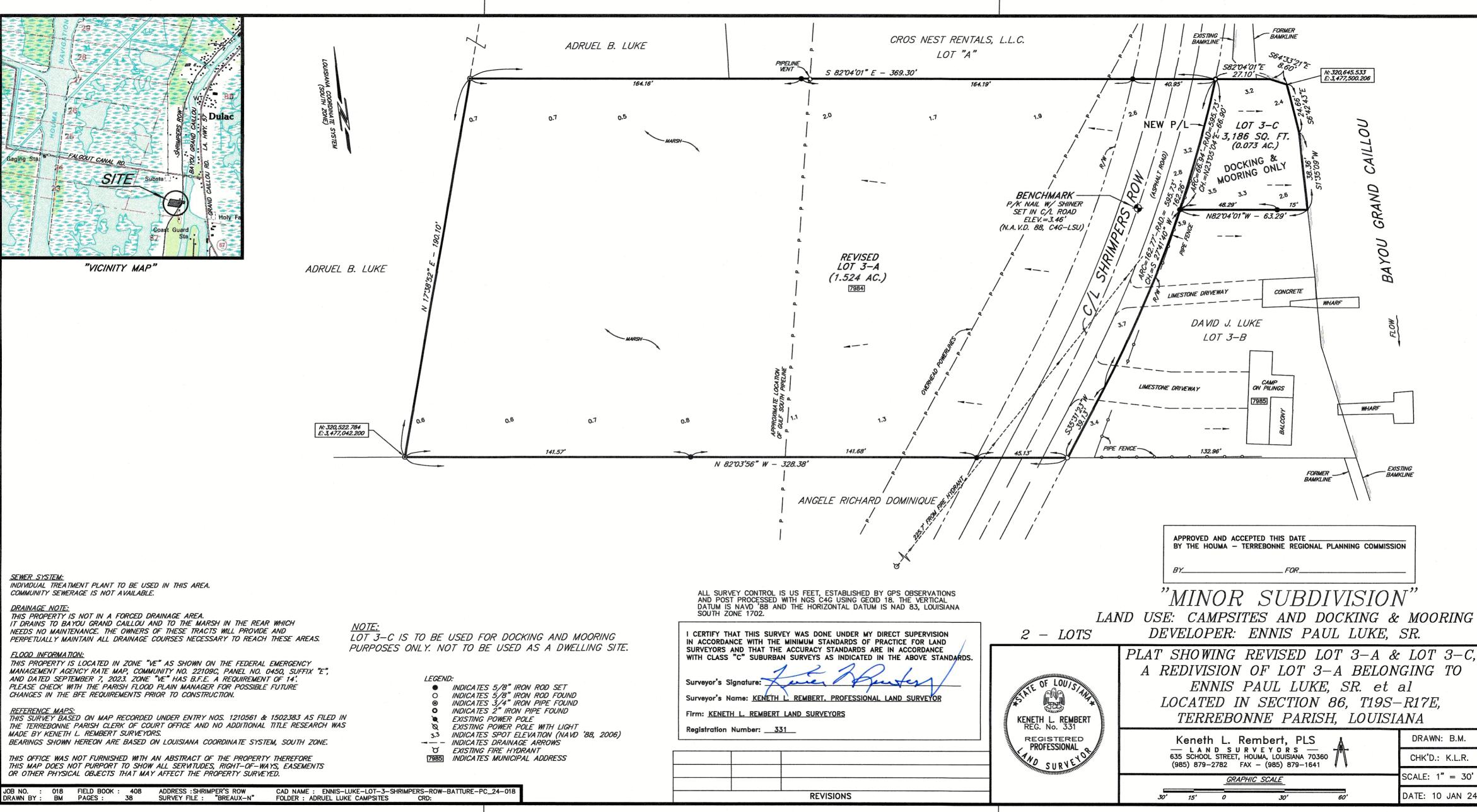


P.O. Box 1446, Houma, Louisiana 70361 Phone (985) 873-6793 • Fax (985) 580-8141 • Email: https://doi.org

#### APPLICATION SUBDIVISION OF PROPERTY

		SURDIVISION C	of prop	ERTY	
APP	ROVAL REQUESTED:				
Α	Raw Land		В	M	obile Home Park
	Re-Subdivision			Re	esidential Building Park
C	Major Subdivision				Conceptual/Preliminary
	Conceptual				Engineering
	Preliminary				Final
	Engineering		D. X	Mi	inor Subdivision
	Final				
	description of the variance	, demonstrate val ullify the intent ar	id hardshi nd purpose	p(s), a	sheet of paper, provide a detailed nd demonstrate why the issuance ordinance which may include the
THE	FOLLOWING MUST BE COM	PLETE TO ENSU	IRE PROC	ESS (	
					ION OF LOT 3-A BELONGING TO
1.	Name of Subdivision: _ENNI	S P. LUKE, SR. et a	al		
2.	Developer's Name & Address	ENNIS P. LUK	E, SR 7099	SHRIM	IPERS ROW DULAC, LA 70353
	Owner's Name & Address:				CRS ROW DULAC, LA 70353
3.	Name of Surveyor, Engineer,				
SITE	INFORMATION:				
4.	Physical Address: 7984 SHI	RIMPERS ROW DU	ILAC, LA		
5.	Location by Section, Townshi			19S-R17	7E
6.	Purpose of Development: R				
7.	Land Use:		8. Sew	erage ]	
	X Single-Family Resid			Co	ommunity
	Multi-Family Reside Commercial	ntial	X		dividual Treatment
	Industrial				ckage Plant her
9.	Drainage:		10. Plan		nit Development: Y 🗌 N 🕅
	Curb & Gutter				cale of Map:
	Roadside Open Dito		-		/24 SCALE:1"=30'
	Rear Lot Open Ditcl	nes		Babiy	trict / Fire Tax Area:
13.	Number of Lots: 2		14. Filing	-	
CER	TIFICATION:				
I, _/	KENETH L. REMBERT , ce	ertify this applicatio	n including	the att	ached date to be true and correct.
KENH	ETH L. REMBERT		An	in	South
	Applicant or Agent	· · · · · · · · · · · · · · · · · · ·	Signature	of App	licant or Ågent
2/1/24	4				865 E
Date					
the Apple Ap	pplication <b>or</b> that he/she has sub rs of the entire land included with nat he/she has been given specifi	mitted with this App in the proposal, that	olication a o at each of t	complet	within the proposal and concurs with the, true and correct listing of all of the d owners concur with this Application, bmit and sign this Application on their
	S P. LUKE, SR		Cm	- 0	Juke Ar.
Print I	Name of Signature		Signature		
2/1/24	4	24			
Date		PC23/ 2 -	2 - 3		

Revised 11/3/2021



#### DRAINAGE NOTE:

IT DRAINS TO BAYOU GRAND CAILLOU AND TO THE MARSH IN THE REAR WHICH NEEDS NO MAINTENANCE. THE OWNERS OF THESE TRACTS WILL PROVIDE AND PERPETUALLY MAINTAIN ALL DRAINAGE COURSES NECESSARY TO REACH THESE AREAS.

MANAGEMENT AGENCY RATE MAP, COMMUNITY NO. 22109C, PANEL NO. 0450, SUFFIX "E", AND DATED SEPTEMBER 7, 2023. ZONE "VE" HAS B.F.E. A REQUIREMENT OF 14'. PLEASE CHECK WITH THE PARISH FLOOD PLAIN MANAGER FOR POSSIBLE FUTURE CHANGES IN THE BFE REQUIREMENTS PRIOR TO CONSTRUCTION.

THE TERREBONNE PARISH CLERK OF COURT OFFICE AND NO ADDITIONAL TITLE RESEARCH WAS MADE BY KENETH L. REMBERT SURVEYORS.

THIS OFFICE WAS NOT FURNISHED WITH AN ABSTRACT OF THIS MAP DOES NOT PURPORT TO SHOW ALL SERVITUDES

OR OTHER PHYSICAL OBJECTS THAT MAY AFFECT THE PR

LOT 3-C I	STO	BE USI	ED FO	R DOCK	KING /	AND .	MOORIN	IG
PURPOSES	ONLY.	NOT	TO BE	USED	AS A	DWE	LLING	SI TE.

LEGEN	D:			
	11/0/04 700	~	10"	1004

COORDINATE SYSTEM	M, SOUTH ZONE.	7	INDICATES DRAINAGE ARROWS		
OF THE PROPERTY		7985			
PES, RIGHT-OF-WAY PROPERTY SURVEYE					
IMPER'S ROW	CAD NAME : ENNIS-LUKE-LOT-3-SHRIMPI	-KOM-	-BATTUKE-PU_24-018		



P.O. Box 1446, Houma, Louisiana 70361 Phone (985) 873-6793 • Fax (985) 580-8141 • Email: https://doi.org

#### APPLICATION SUBDIVISION OF PROPERTY

APPROV	AL REQUESTED:		
Α	Raw Land	B	Mobile Home Park
X	Re-Subdivision		Residential Building Park
C	Major Subdivision		Conceptual/Preliminary
	Conceptual		Engineering
	Preliminary		Final
	Engineering	D	Minor Subdivision
	Final		

Variance(s) – Provide brief description below. On a separate sheet of paper, provide a detailed description of the variance, demonstrate valid hardship(s), and demonstrate why the issuance of the variance would not nullify the intent and purpose of the ordinance which may include the public health, safety, and welfare. (Sec. 24.9.2.1)

THE	FOLLOWING MUST BE COMPLETE TO ENSURE PROCESS OF THE APPLICATION:
1.	Name of Subdivision: Malbrough Lot Line Shift
2.	Developer's Name & Address: DWell and Danna Malbrugh - 4013 Llano Dr. Brura, LA 70343
	Owner's Name & Address: O'Neil and Doma Malbrush - 4013 Llans Dr. Dourg, 14 70:34 3 All owners must be listed, attach additional sheet if necessary
-	All owners must be listed, attach additional sheet if necessary
3.	Name of Surveyor, Engineer, or Architect: <u>CAIS Engineering, CUC - Orlegory Plassance, P.L.S</u>
SITE	EINFORMATION:
4.	Physical Address: (4918,4922,4924,4928,4930,4934,4938,4942) Huy, 56 Hotma, 44 7036
5.	Location by Section, Township, Range: Section 48, T185- R19E
6.	Purpose of Development: Create Residenting / Lots
7.	Land Use: 8. Sewerage Type:
	Single-Family Residential Community Multi-Family Residential Individual Treatment
	Multi-Family Residential Individual Treatment Commercial Package Plant
	Industrial Other
9.	Drainage: 10. Planned Unit Development: Y IN
	Curb & Gutter 11. Date and Scale of Map:
	X Roadside Open Ditches <u>1/9/2024</u> Scale: 1"=100'
	Rear Lot Open Ditches 12. Council District / Fire Tax Area:
13.	Number of Lots: 9 14. Filing Fees: # 142.32
CED	TIFICATION:
UER	
I, _	Gregery Vasance, certify this application including the attached date to be true and correct.
B	Rever Plaisance Strande.
Print	Applicant or Agent Signature of Applicant or Agent
	1/10/24
Date	+/ (0)=
The u	indersigned certifies that he/she is the owner of the entire land included within the proposal and concurs with
ILE A	pulleduori of that he/she has submitted with this Application a complete true and assess that and a
MALICI	is of the entire land included within the proposal, that each of the listed owners concur with this Application, that he/she has been given specific authority by each listed owner to submit and sign this Application on their
ehalf	f.
1	Drail P Mallon 1 7 (MALION A)
Print N	Neil P. Malbrough, 5r. Meg Acloff.
1	Signature Signature
1-	15-24
ale	
	24 Revised 11/3/2021
	$PC_{23}/2 - 3 - 4$

#### **REFERENCE MAPS & BEARINGS:**

BEARINGS ARE BASED ON THE "LOUISIANA COORDINATE SYSTEM SOUTH ZONE 1702 NAD 83" (USING GPS-C4GNET-RTN SYSTEM)

#### REFERENCE MAPS:

1. DIVISION OF PROPERTY BELONGING TO THE LEONARD J. CHABERT ESTATE LOCATED ALONG STATE HIGHWAY NO. 56 IN SECTIONS 18, 30, 31 & 32, T18S-R18E, AND SECTION 48, T18S-R19E, TERREBONNE PARISH, LOUISIANA. BY COASTAL ENGINEERING AND ENVIRONMENTAL CONSULTANTS, INC. DATED: 2/28/2001, REVISED: 5/30/2001

2. PLAN OF REVISED PARCEL F AND REVISED LOT 22R OF NORBY ESTATES SUBDIVISION BELONGING TO LEONARD C. CHABERT LOCATED IN SECTION 18, T18S-R18E, AND SECTION 48, T18S-R19E, TERREBONNE PARISH, LOUISIANA. BY KENETH L. REMBERT

DATED: 12/14/2010.

DATED: 2/16/2018

3. LOT LINE SHIFT - SURVEY OF REVISED PARCEL H OF THE LEONARD J. CHABERT ESTATE LOCATED IN SECTION 48, T18S-R19E, TERREBONNE PARISH, LOUISIANA. BY BAYOU COUNTRY SURVEYING, LLC

DRAINAGE NOTE: DRAINAGE OF THE PROPOSED LOTS WILL BE THROUGH THE EXISTING ROADSIDE DITCHES AND CULVERTS. DRAINAGE DITCHES AND CULVERTS ARE TO BE MAINTAINED BY THE PRIVATE LAND OWNERS AND LOUISIANA DOTD. THERE IS AN EXISTING 20' DRAINAGE SERVITUDE FOR A PRIVATELY MAINTAINED DITCH AT THE NORTHWEST SIDE OF PARCEL H-1.

NOTE: SEWER TREATMENT WILL BE BY INDIVIDUAL SEWER TREATMENT PLANTS.

LAND USE: RESIDENTIAL LOTS

#### NOTE:

APPROVED:

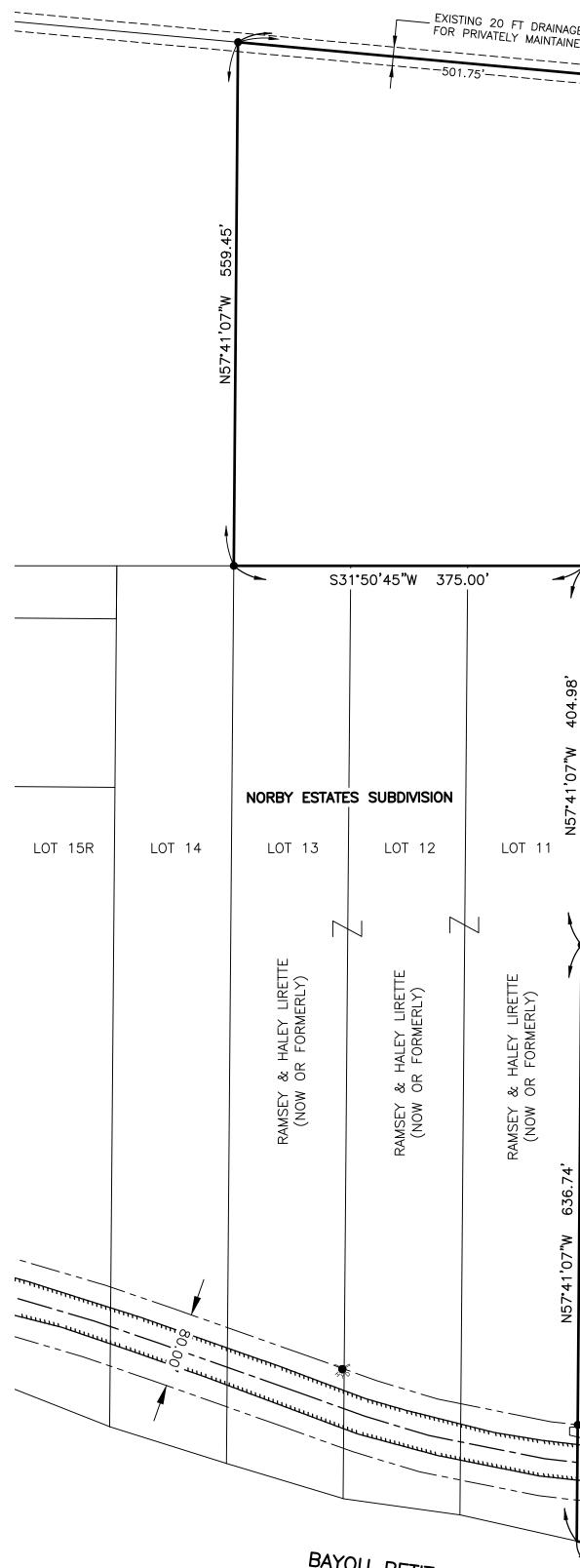
THIS PLAT DOES NOT PURPORT TO SHOW ALL EASEMENTS, SERVITUDES AND/OR RIGHTS-OF-WAY THAT MAY OR MAY NOT EXIST ON THIS PROPERTY. THIS PLAT DOES NOT PURPORT TO SHOW ALL UNDERGROUND UTILITIES AND/OR PIPELINES THAT MAY OR MAY NOT EXIST ON THIS PROPERTY. THIS PLAT WAS PREPARED WITHOUT THE BENEFIT OF A COMPLETE ABSTRACT AND TITLE OPINION.

### FEMA FLOOD ZONE AND HAZARDS

THIS LOT IS LOCATED IN AREAS OF TERREBONNE PARISH 225206 FEMA MAP NUMBER 22109C0475E, EFFECTIVE 9/7/23, ZONE AE, ELEVATION +13.0' CERTIFICATIONS

THIS IS TO CERTIFY THAT THIS SURVEY WAS DONE BY ME OR UNDER MY DIRECT SUPERVISION AND CONTROL, THAT THE SURVEY WAS DONE ON THE GROUND AND WAS DONE IN ACCORDANCE WITH THE MOST RECENT STANDARDS OF PRACTICE FOR LAND SUPERVISION SON AS SET FORTH BY THE STATE OF LOUISIANA, BOARD OF REGISTRATION FOR PROFESSIONAL ENGINEERS AND LAND SURVEYORS AND THAT THE ACCURACY SPECIFICATION AND POSITIONAL TOLERANCES ARE IN ACCORDANCE WITH CLASS "C" SURVEYS INDICATED IN THE ABOVE STANDARDS.

I ALSO CERTIFY THERE ARE NO ENCROACHMENTS ACROSS ANY PROPERTY LINES EXCEPT AS SHOWN



BAYOU PETIT CAILLOU 

PRELIMINARY COPY: THIS DOCUMENT IS NOT TO BE USED FOR CONSTRUCTION, BIDDING, RECORDATION, CONVEYANCE, SALES, OR AS THE BASIS FOR THE ISSUANCE OF A PERMIT.

Gregory J. Plaisance

Reg. No. 5208

PRELIMINARY COPY FOR REVIEW

NAGE	SERVITUDE D DITCH							Ton,		
		oN37*06'	19"E 1308.03'_					THPR		
	(			— —627.18'— — — — —					FRI	
			1	<b>PARCEL H-1</b> 1,116,621 SQ. F 25.634 ACRES	т.		179.10'	NORTH PROF	See See	CUBDWIS
									/	
	• -				LINE	r— — — — — –			<b>k</b> .	J S J
404.98'		 	               	        U  N	LINE	         	                 		413.16' 821.20,42 182.43 MERLY)	5"₩ 🖌 ∖ ∿
				LOT	LOT LI	LOT LINE	'		Ш Я Я	7
N57.41'07"W	ORIGINAL LOT		ORIGINAL		ORIGINAL	ORIGINAL L			S57.41'07"E S57.41'07"E LAF (NOW OR FG	VIONA C. LAP (NOW OR FO LOT
	125.00'	105.00'	105.002	S32°18'53"W					NORBY ESTA	TES SUBDIVISION
1	125.00'	125.00'	125.00'	125.00'	125.00' /	125.00'	125.00' /	125.00'	À	
	REMAINDER OF LOT 10 81,260 SQ. FT. 1.866 ACRES	<b>REMAINDER</b> <b>OF LOT 9</b> 83,220 SQ. FT. 1.910 ACRES	REMAINDER OF LOT 8 82,193 SQ. FT. 1.887 ACRES	REMAINDER OF LOT 7 78,248 SQ. FT. 1.796 ACRES	REMAINDER OF LOT 6 72,297 SQ. FT. 1.660 ACRES , 48.1 29	REMAINDER OF LOT 5 65,495 SQ. FT. 1.504 ACRES 20 96 4	REMAINDER OF LOT 4 58,053 SQ. FT. 1.332 ACRES	REMAINDER OF LOT 3 49,691 SQ. FT. 1.141 ACRES	1'07"E 362.25'	And a stand of the
636.74'	48,	<b>,</b> 66	647.15'	604.87'			.41°07"W	DIGH		
	663.48'	667.99'			M"70*	N57 <b>.</b> 41'07"W	227.2	Transan under		<i>y</i>
N57*41*07"W	M., 20,	M"20	N57*41'07"W	7.41°07"W	N57 <b>-</b> 41'07"W	Z Z J	TUTTINT	AND	1	
N57.	N57•41°07"W	N57•41'07"W	N57•4	N57		Turner	Martin Line I	:02"W		
	2	Z			DITCH	TTTTTTTTTTTTTTTTTTTTTTTTTTTTTTTTTTTTTT		502 <sup>53</sup> 02 <sup>°W</sup>		
					Diller and the second s		505 <sup>26</sup> 15"W/			
		•		HIL HILL HILL HILL		508.17'31"W				
— 	LA HWY 56				2'29"W	508,36.85				
ł			t l	174"W	509 <sup>•19</sup> <sup>•29</sup> "W					
	S44 <sup>•</sup> 23'31"W 127.83'	S34'22'49"W	\$22°51'09"W	\$13 <sup>3754</sup> 131.96						
	127.83,	、S34°22'48"W人 125.08'	126.72							
										OWNERS: O'NEIL M DONNA C 4013 LL BOURG,

LEGEND

FIRE HYDRANT

SCALE IN FEET

100'

<u>SCALE: 1" = 100'</u>

200'

100' 50'

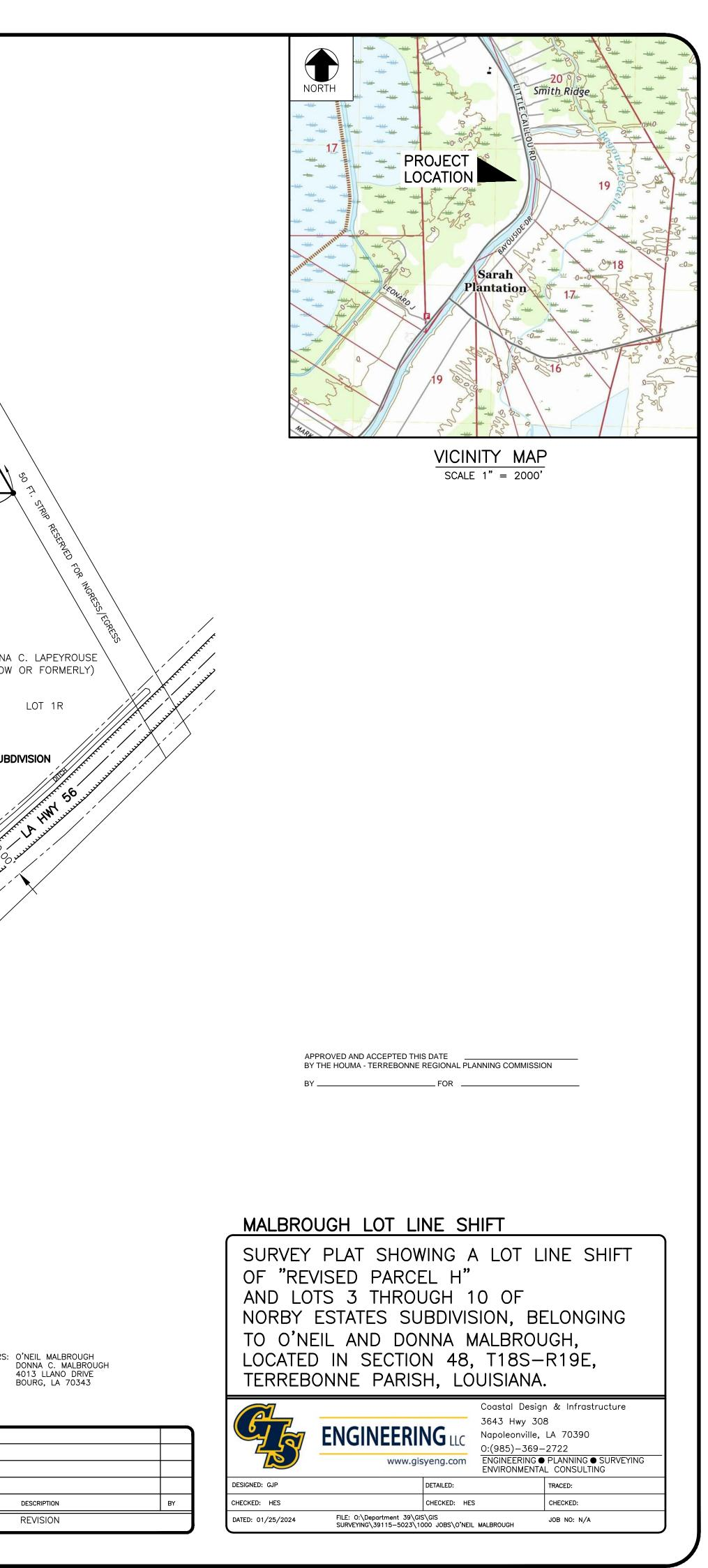
FOUND 1-1/2" IRON PIPE

SET 5/8" IRON ROD

0

•

DESCRIPTION



Houma-Terrebonne Regional Planning Commission P.O. Box 1446, Houma, Louisiana 70361 Phone (985) 873-6793 • Fax (985) 580-8141 • Email: httpcinfo@tpcg.org

## APPLICATION

SUBDIVISION OF PROPERTY						
APP	PROVAL REQUESTED:					
A	Raw Land	B		Mobile Home Park		
	Re-Subdivision			Residential Building Park		
C	Major Subdivision		3 <b>-</b>	Conceptual/Preliminary		
	Conceptual		-	Engineering		
	Preliminary		-	Final		
	Engineering	D	<i>x</i>	Minor Subdivision		
	Final					
	Variance(s) – Provide brief description belo description of the variance, demonstrate v of the variance would not nullify the intent public health, safety, and welfare. (Sec. 24.	alid hard	ship(s)	, and demonstrate why the issuance		
THE	FOLLOWING MUST BE COMPLETE TO ENS					
1.	A Division of property Name of Subdivision: <u>and Tract WW-2</u>	belonging	to Will:	iam J. Washam to create Tract WW-1		
2.						
	Owner's Name & Address: William J. Washam, 7060 Main St., Houma, LA 70360					
				<i>tional sheet if necessary</i> <i>PE, PLS, Inc., 627 Jackson St.,</i>		
3.	Name of Surveyor, Engineer, or Architect:	Thibodaux	, LA 70	<i>301</i>		
SITE	INFORMATION:					
4.	Physical Address: 7060 & 7064 Main St., Hot	uma, LA 7	0360			
5.	Location by Section, Township, Range: <u>Section 6, T17S-R17E</u>					
6.	Purpose of Development: Create one (1) New Lot of Record					
7.	Land Use:	8. Se		е Туре:		
	Single-Family Residential Multi-Family Residential			Community Individual Treatment		
	Commercial			Package Plant		
0	Industrial		))	Other		
9.	Drainage: Curb & Gutter			Unit Development: Y 🗌 N 🔀		
	x Roadside Open Ditches			23 1"=30'		
	Rear Lot Open Ditches Other			District / Fire Tax Area:		
13.	Number of Lots: 2	17 ST 10 - 10 - 10 - 10 - 10 - 10 - 10 - 10	istrict #	<u>83 Voisin / Bayou Cone</u> es: \$142.38		
CER.	TIFICATION:	14. 14	ing i et	φ142.36		
Leo	eenard J. Chawin TIE, certify this application		Jun	AL. M. IT		
1 1011 /	Applicant or Agent	Signatu	ure of A	pplicant or Agent		
Date	111/24	1				
owner	ndersigned certifies that he/she is the owner of the pplication <b>or</b> that he/she has submitted with this Ap is of the entire land included within the proposal, th that he/she has been given specific authority by eac f.	pplication a	a comp f the lis	lete, true and correct listing of all of the		

PC231 2 - 4 -

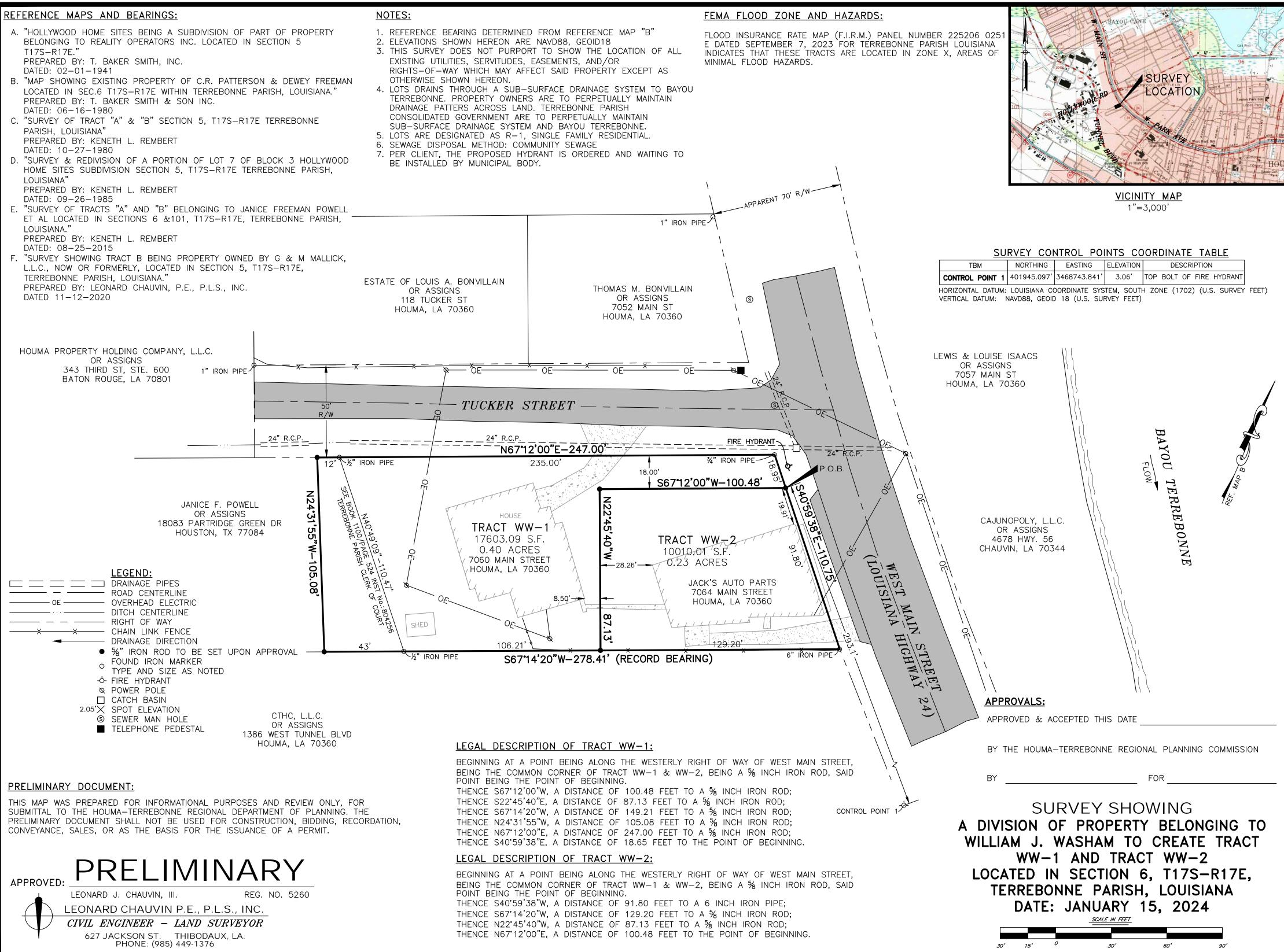
Washam

Eve

Print Name of Signature 24

Evelyn Washam

Revised 11/3/2021



\\SERVER\SHARED FOLDERS\COMPANY\CAD\23-3169 JACKS AUTO PARTS\23-3169 PRELIMINARY SKETCH.DWG

P.O. Box 1446, Houma, Louisiana 70361 Phone (985) 873-6793 • Fax (985) 580-8141 • Email: httpcinfo@tpcg.org

APPLICATION						
		ON OF PROPE	RTY			
<u>APP</u>	ROVAL REQUESTED:					
A	Raw Land	B	Mobile Home Park			
7	Re-Subdivision		Residential Building Park			
C	Major Subdivision		Conceptual/Preliminary			
	Conceptual		Engineering			
	Preliminary		Final			
	Engineering	D. <i>x</i>				
	Final					
	Variance(s) – Provide brief description b description of the variance, demonstrate of the variance would not nullify the inte public health, safety, and welfare. (Sec.	e valid hardship nt and purpose	(s), and demonstrate why the issuance			
THE	FOLLOWING MUST BE COMPLETE TO E		ESS OF THE APPLICATION			
1.						
	Name of Subdivision: <u>Division of Property</u>					
2.	Developer's Name & Address: <u>Hebert Fai</u>					
	Owner's Name & Address: <u>Hebert Farm</u> <u>All</u> owners must	& Land Demolitic st be listed, attach a	on, LLC, 1319 Hwy. 55, Montegut 70377 dditional sheet if necessary			
3.	Name of Surveyor, Engineer, or Architect:	Leonard Chaux	n, PE, PLS, Inc., 627 Jackson St., 70201			
	INFORMATION:	_1mboudux, LA	/0301			
4.	Physical Address: 7818 Hwy. 56, Chauvin, LA 70344					
5.	Location by Section, Township, Range:	Section 93 & 94, 1	T21S-R18E			
6.	Purpose of Development: <u>Create Seventee</u>	en (17) Lot Extens	ions			
7.	Land Use:	8. Sewer	age Type:			
	Single-Family Residential		_ Community			
	Multi-Family Residential Commercial	<u> </u>	_ Individual Treatment Package Plant			
	Industrial		Other			
9.	Drainage:	10. Planne	– ed Unit Development: Y □ N ⊠			
	Curb & Gutter		nd Scale of Map:			
	Roadside Open Ditches	201601 2016 I	024 and 1"=5,000'			
	Rear Lot Open Ditches x Other		il District / Fire Tax Area:			
13.	Number of Lots: 17	S 61 6 7 6	t #8 / Fire Dist. 7 - Little Caillou Fees: \$229.28			
		14. Thing I				
	EONARD J. CHAUVIN I, certify this applie		an attached data to be true and essent			
	APD J. CHAUVIN, TH Applicant or Agent	Jun	f Applicant or Agent			
21	5/24	9				
Date	1					
owner	ndersigned certifies that he/she is the owner of toplication $or$ that he/she has submitted with this s of the entire land included within the proposal at he/she has been given specific authority by e	Application a con I. that each of the	mplete, true and correct listing of all of the			
Print Name of Signature Signature						
2 -	S-2U	Signature				

PC231 2 - 5 - 6

Date

Revised 11/3/2021

### **REFERENCE MAPS AND BEARINGS:**

- A. "EXHIBIT "A" MAP SHOWING BOUNDARY AGREEMENT BETWEEN ROBINSON CANAL LAND COMPANY, LTD. AND THE LOUISIANA LAND AND EXPLORATION CO. IN SECTIONS 93, 94, 95, T21S-R18E TERREBONNE PARISH, LOUISIANA." ENTRY NUMBER: 930071
- B. "ROBINSON CANAL CAMP SITES TRACT "D" BEING A PORTION OF PROPERTY OF ROBINSON CANAL LAND CO., INC. SECTIONS 93 AND 94, T21S-R18E TERREBONNE, PARISH, LOUISIANA." PREPARED BY: MORRIS P. HEBERT, INC. DATED: 10-4-1984 REVISED: 01-15-1986 ENTRY NUMBER: 778962
- C. "ROBINSON CANAL CAMP SITES TRACT "D-1" RE-DIVISION OF A PORTION OF ROBINSON CANAL CAMP SITES TRACT "D" SECTIONS 93 & 94, T21S-R18E, TERREBONNE PARISH, LOUISIANA." PREPARED BY: MORRIS P. HEBERT, INC. DATED: 04-20-1996 REVISED: 05-31-1996 ENTRY NUMBER: 981031

### F.E.M.A. FLOOD ZONES AND HAZARDS:

FLOOD INSURANCE RATE MAP (F.I.R.M.) PANEL NUMBER 225206 0650 E DATED SEPTEMBER 7, 2023 INDICATE THAT THESE LOTS ARE LOCATED IN ZONE AE (+14.0') AND ZONE AE (+13.0').

### NOTES:

- 1. REFERENCE BEARING DETERMINED FROM REFERENCE MAP "B" 2. ELEVATIONS SHOWN HEREON ARE NAVD88, GEOID 18
- 3. THIS SURVEY DOES NOT PURPORT TO SHOW THE LOCATION OF ALL EXISTING SERVITUDES, EASEMENTS, AND/OR RIGHTS-OF-WAY WHICH MAY
- AFFECT SAID PROPERTY EXCEPT AS OTHERWISE SHOWN HEREON. 4. THIS SURVEY WAS PREPARED FROM INFORMATION PROVIDED BY THE CLIENT AND WAS PERFORMED WITHOUT THE BENEFIT OF A CURRENT TITLE
- REPORT. 5. FLOOD INSURANCE RATE MAP FLOOD ZONE LINES ARE SCALED FROM PANEL NUMBER 225206 0650 E, DATED SEPTEMBER 7, 2023 FOR
- TERREBONNE PARISH, LOUISIANA (ALL JURISDICTIONS). 6. LOT EXTENSIONS CAN ONLY BE PURCHASED BY ADJOINING LAND OWNERS.

S86'13'00"E-6412.17'

### REMAINING 158.29 ACRES ORIGINAL 171.01 ACRES HEBERT LAND AND DEMOLITION

637.97'

ACRES: 0.76 S.F.: 32938.56 638.02' LOT EXTENSION 19B

ACRES: 0.77 S.F.: 33387.69 6.39 12'

LOT EXTENSION 18A ACRES: 0.75 S.F.: 32638.56 640.49'

LOT EXTENSION 18B ACRES: 0.76 S.F.: 33153.17 N86°13'00"W-641.84'

N8613'00"W-4253.41' (RECORD BEARING)

SECTION 94 SECTION 93

PRELIMINARY DOCUMENT:

THIS MAP WAS PREPARED FOR INFORMATIONAL PURPOSES AND REVIEW ONLY, FOR SUBMITTAL TO THE HOUMA-TERREBONNE REGIONAL PLANNING COMMISSION. THE PRELIMINARY DOCUMENT SHALL NOT BE USED FOR CONSTRUCTION, BIDDING, RECORDATION, CONVEYANCE, SALES, OR AS THE BASIS FOR THE ISSUANCE OF A PERMIT.



\SERVER\SHARED FOLDERS\COMPANY\CAD\23-3221 HEBERT LAND AND DEMO\PRELIMINARY PLAT - HEBERT LAND.DWG



$\frac{120.07'}{107} \frac{120.06'}{26_{A}}$	
$\begin{array}{c} & \downarrow_{Or} \times 0.67' \\ & \downarrow_{Or} \times 0.67' \\ & \uparrow_{1181} \longrightarrow 005 \\ & \downarrow_{PHEASEA} & \downarrow_{HHITE} \\ & \downarrow_{Or} \times 0.67' \\ & \downarrow_{ASEA} \longrightarrow 0.67' \\ & \downarrow$	SURVEY
DT 25A	VICINITY MAP 1"=5,000'
NALLC 4 56	
00.00	
A A A A A A A A A A A A A A A A A A A	
	REF.
	CALLOU B
	BATOL PRINT COM
S DI	BRT BRT
	BENCHMARK TABLEBENCHMARKSNORTHINGEASTINGELEVATIONDESCRIPTIONBENCHMARK #1280849.12'3499197.56'5.28'FIRE HYDRANT
	HORIZONTAL DATUM: LOUISIANA COORDINATE SYSTEM, SOUTH ZONE (1702) (U.S. SURVEY FEET) VERTICAL DATUM: NAVD88, GEOID 18 (U.S. SURVEY FEET) APPROVALS:
	APPROVED & ACCEPTED THIS DATE BY THE HOUMA-TERREBONNE REGIONAL PLANNING COMMISSION BY FOR
	SURVEY SHOWING A DIVISION OF PROPERTY BELONGING TO
<u>LEGEND:</u> — — — — — RIGHT OF WAY — · — · — · — F.I.R.M. ZONE	HEBERT FARM & LAND DEMOLITION, L.L.C. TO CREATE 17 LOT EXTENSIONS OCATED IN SECTIONS 93 & 94, T21S-R18E, TERREBONNE PARISH, LOUISIANA

TERREBONNE PARISH, LOUISIANA

DATE: JANUARY 9, 2024

SCALE IN FEET

RIGHT OF WAT — F.I.R.M. ZONE SECTION LINE O FOUND 1" IRON PIPE UNLESS NOTED OTHERWISE  $\triangle$  calculated point -Ó- FIRE HYDRANT